

STATE OF OHIO DEPARTMENT OF TRANSPORTATION JEF-FERNWOOD RD. VILLAGE OF WINTERSVILLE

CROSS CREEK TOWNSHIP JEFFERSON COUNTY

INDEX OF SHEETS:

TITLE SHEET	1
SCHEMATIC PLAN	2
TYPICAL SECTIONS	3-4
GENERAL NOTES	5
MAINTENANCE OF TRAFFIC	6-7
GENERAL SUMMARY	8
PROJECT SITE PLAN	9
PLAN AND PROFILE	10
CROSS SECTIONS	11-17
SIDE APPROACHES	18-25
SUPERELEVATION TABLE	26-30
DRIVE DETAILS	31
DRAINAGE DETAILS	<i>32-37</i>
TRAFFIC CONTROL	38-39
RIGHT OF WAY	40-50
SOIL PROFILES	

HORIZONTAL ALIGNMENT: SUPERELEVATION	6-27-14	2					CONCTRUCTIO		SUPPLEMENTAL
VERTICAL ALIGNMENT: STOPPING SIGHT DISTANCE	6-27-14	10 12			51	ANDARD	CONSTRUCTIO	V DRAWINGS	SPECIFICATIONS
STOFFING SIGHT DISTANCE	0-27-14	10, 12		BP-1.1 7/28/	00 MGS-1.1	7/19/13	MT-105.10 7/19/13		800-2015 1/21/15
				BP-2.1 7/19	/13 MGS-2.	1 7/19/13			832 1/17/14
				BP-2.2 7/18/	08 MGS-4.	2 7/19/13	TC-41.20 10/18/13		
			ENGINEERS SEAL:	BP-3.1 7/18	/14 MGS-5.	3 7/19/13	TC-41.40 10/18/13		
UNDERGROUND UTILI	TIES		LINGINEERS SEAL:	BP-4.1 7/19	/13		TC-42.20 10/18/13		
CONTACT BOTH SERVICES TWO WORKII	NG DAYS			BP-5.1 7/19	/13 HW-2.1	1/18/13	TC-52.10 10/18/13		
BEFORE YOU DIG."			NTE OF OH	BP-7.1 7/18	/14 HW-2.2	1/18/13	TC-52.20 7/18/14		
1L			JOHN J.				TC-71.10 1/17/14		
		PLAN PREPARED BY:	A. DOE .	CB-2.1 1/18	/13 LA-1.1	10/15/10			
OHIO Call Before Call Before 1-800-36		JOHN J. DOE & ASSOC., INC.	┃	CB-2.2 1/17	/14 LA-1.2	10/15/10			SPECIAL
	2-2764	CONSULTING ENGINEERS	TE CISTERE	CB-2.3 1/18					PROVISIONS
SERVICE			STONAL ENGLA		MH-1.1	1/18/13			FROVISIONS
(Non-members must be called direct		9999 ENGLISH DRIVE	A CONTRACT		/13 MH-1.2	1/18/13			REINFORCED EARTH
OIL & GAS PRODUCERS		COMPUTERLAND, OHIO 00000	SIGNED: John J. Doe	DM-4.4 7/20	/12 MH-1.3	1/18/13			5/27/14
UNDERGROUND PROTECTION SER	RVICE								 WATERWAY PERMIT
1-800-925-0988			DA TE:11/11/14						1/23/15

 \bigcirc

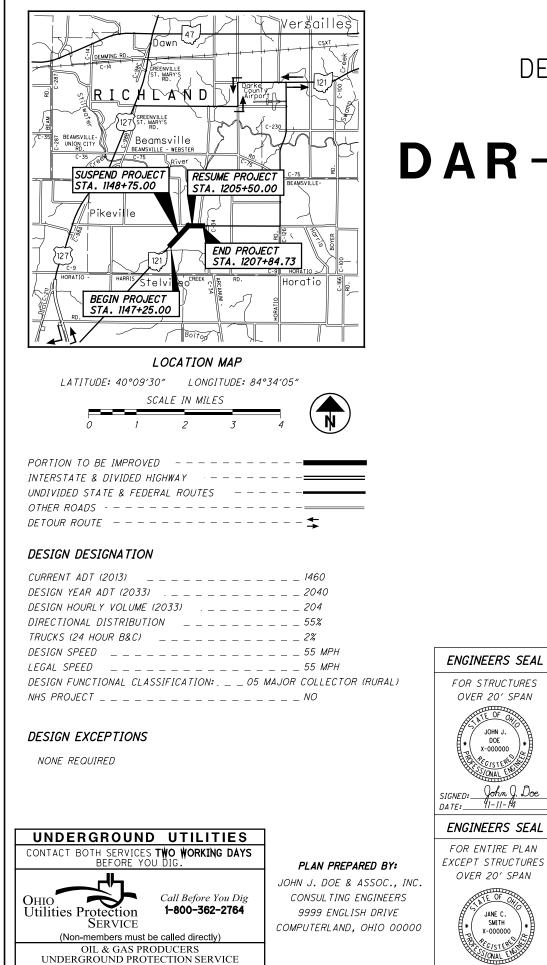
 \bigcirc

 \bigcirc

 \bigcirc

PROJECT DESCRIPTION UPGRADING 0.44 MILE OF FERNWOOD ROAD BY WIDENING AND RESURFACING, INCLUDING NEW STORM SEWER SYSTEM, CURB AND GUTTER, SIDEWALK. TRAFFIC CONTROL SIGNS AND PAVEMENT MARKINGS. EARTH DISTURBED AREAS PROJECT EARTH DISTURBED AREAS PROJECT EARTH DISTURBED AREAS 2.1 ACRES		SP 1302			
CURB AND GUTTER, SIDEWALK. TRAFFIC CONTROL SIGNS AND PAVEMENT MARKINGS. EARTH DISTURBED AREAS PROJECT EARTH DISTURBED AREA: 3.1 ACRES ISTIMATED CONTRACTOR EARTH DISTRUBED AREA: 0.5 ACRES NOTICE OF INTENT EARTH DISTURBED AREA: 4.9 ACRES PROJECIFICATIONS THE STANDARD SPECIFICATIONS OF THE STATE OF DHIO, DEPARTMENT OF TRANSPORTATION, INCLUDING CHANGES AND SUPPLEMENTAL SPECIFICATIONS LISTED IN THE PROPOSAL SHALL GOVERN THIS IMPROVEMENT.		DATE OUL	2013	DJECT NO.	(762)
CURB AND GUTTER, SIDEWALK. TRAFFIC CONTROL SIGNS AND PAVEMENT MARKINGS. EARTH DISTURBED AREAS PROJECT EARTH DISTURBED AREA: 3.1 ACRES ISTIMATED CONTRACTOR EARTH DISTRUBED AREA: 0.5 ACRES NOTICE OF INTENT EARTH DISTURBED AREA: 4.9 ACRES PROJECIFICATIONS THE STANDARD SPECIFICATIONS OF THE STATE OF DHIO, DEPARTMENT OF TRANSPORTATION, INCLUDING CHANGES AND SUPPLEMENTAL SPECIFICATIONS LISTED IN THE PROPOSAL SHALL GOVERN THIS IMPROVEMENT.	ROJECT DESCRIPTION			L PR(S
PROJECT EARTH DISTURBED AREA: 3.1 ACRES STIMATED CONTRACTOR EARTH DISTRUBED AREA: 0.5 ACRES NOTICE OF INTENT EARTH DISTURBED AREA: 4.9 ACRES PROJECT EARTH DISTURBED AREA:	ND RESURFACING, INCLUDIN TURB AND GUTTER, SIDEWAL	NG NEW STORM SEWER S		FEDERA	E 02
PROJECT EARTH DISTURBED AREA: 3.1 ACRES STIMATED CONTRACTOR EARTH DISTRUBED AREA: 0.5 ACRES NOTICE OF INTENT EARTH DISTURBED AREA: 4.9 ACRES PROJECT SPECIFICATIONS 100 0000000000000000000000000000000000	ARTH DISTURBED AREA	45			6
VEMENT	STIMATED CONTRACTOR EA	RTH DISTRUBED AREA:	0.5 ACRES		54
LVEMENT				NO	
LVEMENT	2013 SPECIFICATIONS	5		DJECT	
RAILROAD INVOLVEMENT	HE STANDARD SPECIFICATI DHIO, DEPARTMENT OF TRA HANGES AND SUPPLEMENTA	ONS OF THE STATE OF NSPORTATION, INCLUD L SPECIFICATIONS LIS	ING TED INT.	CONSTRUCTION PRO	
				RAILROAD INVOLVEMENT	NONE
	TRAFFIC WILL BE AS SE			1	2
PROVISIONS FOR THE MAINTENANCE AND SAFETY OF TRAFFIC WILL BE AS SET FORTH ON THE PLANS AND	ESTIMATES.				000
TRAFFIC WILL BE AS SET FORTH ON THE PLANS AND	APPROVED				3
TRAFFIC WILL BE AS SET FORTH ON THE PLANS AND	UAIE MAYO	r, village of Winfer	SVILLE		
APPROVED	APPROVED				ш.
APPROVED MAYOR, VILLAGE OF WINTERSVILLE		PICT DEPUTY DIRECTOR			
APPROVED MAYOR, VILLAGE OF WINTERSVILLE					-
APPROVED DISTRICT DEPUTY DIRECTOR				7	

_ _ _ _ _ _ _ _ _



1-800-925-0988

STATE OF OHIO DEPARTMENT OF TRANSPORTATION

DAR-121-(21.73)(22.83)

RICHLAND TOWNSHIP

DARKE COUNTY

INDEX OF SHEETS:

TITLE SHEET	1
SCHEMATIC PLAN	2
TYPICAL SECTIONS	3-4
GENERAL NOTES	5
MAINTENANCE OF TRAFFIC	6
GENERAL SUMMARY	8
PROJECT SITE PLAN	9
PLAN AND PROFILE	10-17
CROSS SECTIONS	17-23
CHANNEL CROSS SECTIONS	23-25
STRUCTURES OVER 20' SPAN	25-30
RIGHT OF WAY	31-36
SOIL PROFILES	

		SIGNED: JOHN J. DOE SCISIENT SIGNED: DOE SIGNED: SIGNED: SIGNE			1	NDARD	CONSTRUCTI	ON DRAWINGS		SUPPLEME SPECIFICA	
		DATE: 91-11-14	BP-3.1	7/18/14		1/18/13				800-2015	1/21/15
		ENGINEERS SEAL	BP-4.1	1/19/13	WQ-1.2	1/18/13				832	1/17/14
IES		FOR ENTIRE PLAN	DM-1.1	1/18/13	AS-1-81	1/18/13					
DAYS	PLAN PREPARED BY:	EXCEPT STRUCTURES	DM-4.1		EXJ-4-87						
		OVER 20' SPAN			PSBD-2-0						
	JOHN J. DOE & ASSOC., INC. CONSULTING ENGINEERS 9999 ENGLISH DRIVE	CONSULTING ENGINEERS 9999 ENGLISH DRIVE	MGS-1.1 MGS-2.1	7/19/13	TST-1-99	1/17/14					
ou Dig			MGS-4.2	7/19/13							
2764			MGS-5.3	7/19/13						SPECIAL PROVISION	
	COMPUTERLAND, OHIO 00000	目*(x-000000)*目									
		E CISTER S	LA-1.1	10/15/10							
ICE		SONAL ENDIT	LA-1.2	10/15/10						WATERWAY	
		SIGNED: Jane, C. Smith								PERMIT	1/23/15
		DATE:	·							+	
		1	1					I	I	<u>.</u>	

 \bigcirc

 \bigcirc

 \bigcirc

		SP 1302-2	
		DATE: JUL. 2015	ך אן
REPLACEMENT O	F 0.07 MILE OF SI F TWO STRUCTURES	TATE ROUTE 121 BY 5 OVER A BRANCH OF 7 APPROACH RECON-	FEDERAL PROJECT NO
EARTH DISTL	IRBED AREAS		
ESTIMATED CONT	DISTURBED AREA: TRACTOR EARTH DI NT EARTH DISTURB	5.4 ACRES STRUBED AREA: 2.1 ACRES ED AREA: 7.5 ACRES	s No. S
2013 SPECIF.	ICATIONS		PID 146
OHIO, DEPARTME		THE STATE OF ATION, INCLUDING IFICATIONS LISTED	
			CONSTRUCTION PROJEC
			railroad involvement NONE
MAKING OF THIS TO TRAFFIC OF	5 IMPROVEMENT WI	AND DECLARE THAT THE LL REQUIRE THE CLOSING THAT DETOURS WILL HEET 1.	R-121-(21,73)(22,83)
APPROVED DATE	DISTRICT DEPU	TY DIRECTOR	DAR-121-(
APPROVED			
DATE	DIRECTOR, DEP. TRANSPORTATIO		$\left(\begin{array}{c} 1\\ 36\end{array}\right)$



STATE OF OHIO DEPARTMENT OF TRANSPORTATION

TUS-93-8.02

RECONSTRUCTION OF EXISTING SEPARATED CROSSING WITH THE OHIO CENTRAL RAILROAD

WAYNE TOWNSHIP TUSCARAWAS COUNTY

INDEX OF SHEETS:

TITLE SHEET	1
SCHEMATIC PLAN	2
TYPICAL SECTIONS	3
GENERAL NOTES	4
MAINTENANCE OF TRAFFIC	5-7
GENERAL SUMMARY	8
PROJECT SITE PLAN	9
PLAN AND PROFILE	10-11
CROSS SECTIONS	12-13
TRAFFIC CONTROL	14
STRUCTURES OVER 20 FOOT SPAN	15-21
RIGHT OF WAY	22-28
SOIL PROFILES	

		JOHN J. DOE X-000000 CC/51E								
		SIGNED: John J. Doe			STAND	ARD CONSTR	UCTION DRAWIN	IGS	SUPPLE SPECIFIC	
		DATE: 11/11/14	BP-3.1	7/18/14	AS-1-81 1/18	2/13			800-2015	1/21/15
		ENGINEERS SEAL	BP-4.1	7/19/13	CPA-1-08 7/18				832	1/17/14
ES		LNOINLENS SLAL	BP-5.1	7/19/13	CS-1-08 7/18					
DAYS		FOR ENTIRE PLAN	DM-1.1	1/18/13	SBR-1-99 7/19	/02				
		EXCEPT STRUCTURES	DM-1.4	1/18/13	MT-96.11 7/1	3/14				
	<i>ELAN PREPARED BY;</i> JOHN J. DOE & ASSOC., INC. CONSULTING ENGINEERS	J. DOE & ASSOC., INC.	DM-4.4	7/20/12		9/13				
u Dig					MT-96.26 7/1	A/13				
2764			MGS-1.1	1/20/12						
	9999 ENGLISH DRIVE	JANE C.	MGS-2.1	7/19/13					SPE	CIAL
	COMPUTERLAND, OHIO 00000	H-9 X-000000	MGS-3.1	7/18/14						ISIONS
		CISTER NO	MGS-4.2 MGS-5.3	<u>7/19/13</u> 7/19/13					WATERWA	Y PERMIT
ICE		SOUNAL ELECT	105 5.5	1719715					1/23	
		SIGNED: Jane C. Smith	RM-4.2	7/19/13						
		DATE:0 11/11/14								

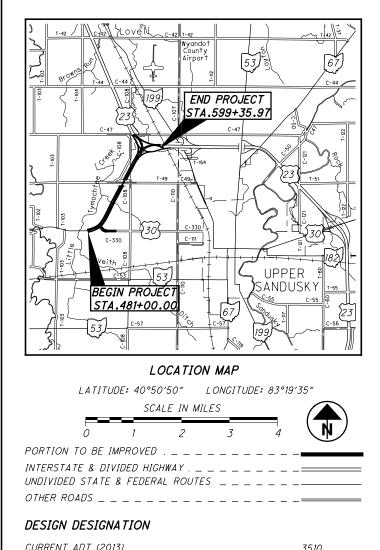
 \bigcirc

 \bigcirc

 \bigcirc

 \bigcirc

		SP 13	02-3		
PROJECT DESC REHABILITATION C OVER THE OHIO CU MENT OF THE BRIL EARTH DISTURE	F THE EXISTING ENTRAL RAILROA DGE DECK AND AF	STRUCTURE D BY REPLACE-		FEDERAL PROJECT NO.	E073 (345)
PROJECT EARTH D ESTIMATED CONTR NOTICE OF INTEN 2013 SPECIFICA THE STANDARD SP OHIO, DEPARTMEN CHANGES AND SUP IN THE PROPOSAL	ISTURBED AREA: ACTOR EARTH DI EARTH DISTURE TIONS ECIFICATIONS OF T OF TRANSPOR PLEMENTAL SPEC	BED AREA: THE STATE OF TATION, INCLUD. VIFICATIONS LIS	4.9 ACRES	PID NO.	22512
THE MAKING OF THE CLOSING T PROVISIONS FC	DVE THESE PLAN THIS IMPROVEM D TRAFFIC OF T R THE MAINTENA E AS SET FORTH	ENT WILL NOT R HE HIGHWAY AND NCE AND SAFET	PEQUIRE THAT YOF	RAILROAD INVOLVEMENT CONSTRUCTION PROJECT NO	OHIO CENTRAL R.R.
APPROVED	_ DISTRICT DEF	EPARTMENT OF			TUS-93-8.02
				($\frac{1}{28}$



DESIGN YEAR ADT (2033) 4880
DESIGN HOURLY VOLUME (2033) 488
DIRECTIONAL DISTRIBUTION 55%
TRUCKS (24 HOUR B&C) 20%
DESIGN SPEED 70 MPH
Τ _d 20%
LEGAL SPEED 55 MPH
DESIGN FUNCTIONAL CLASSIFICATION: 06 FREEWAY (RURAL
NHS PROJECT NO

DESIGN EX

NONE REQU

4R ADT (2033)	4880	PLAN AND PROFILE - T.R.49	131-134	WYA-30-1129 RAMP B	447-467
URLY VOLUME (2033)	488	PLAN AND PROFILE - T.R.47	135-138	WYA-23-2589 L	468-480
AL DISTRIBUTION	55%	CROSS SECTIONS - U.S.R. 30	139-161	WYA-23-1589 R	481-492
A HOUR B&C) EED ED ED NCTIONAL CLASSIFICATION: TCT	20% 70 MPH 20% 55 MPH _ 06 FREEWAY (RURAL)	CROSS SECTIONS - INTERCHANGE RAMPS CROSS SECTIONS - MAINTENANCE DRIVE CROSS SECTIONS - SERVICE ROAD CROSS SECTIONS - CONNECTOR ROAD CROSS SECTIONS - C.R.108 CROSS SECTIONS - T.R.49 CROSS SECTIONS - T.R.47	162-208 209-210 211-215 216-218 219-238, 222A 239-253 254-269	WYA-30-1603 RIGHT OF WAY SOIL PROFILE SHEETS NOT USED	493-507 508-521 248, 279
XCEPTIONS QUIRED	<i>_ NO</i>				
ERGROUND UTILITIE	ES				
F BOTH SERVICES TWO WORKING D	AYS				SUD

UNDERGROUND UTILITIES														
CONTACT BOTH SERVICES TWO WORKING DAYS BEFORE YOU DIG.					51	ANDARD	CONSTR	UCTION	DRAWING	s			SUPPLEI SPECIFIC	
Call Before You Dig			BP-1.1	7/28/00		7/19/13			HL-10.31				800-2015	1/21/
OHIO Call Before You Dig Utilities Protection 1-800-362-2764	ENGINEERS SEAL	ENGINEERS SEAL	CB-2.2	1/17/14	MGS-2.1 MGS-3.1	7/19/13 7/18/14			HL-20.11 HL-20.14		TC-12.30 TC-21.10	10/18/13	832	1/17/
SERVICE (Non-members must be called directly)	FOR STRUCTURES	FOR ENTIRE PLAN	CB-3.1 CB-3.2		MGS-4.2 MGS-5.3	7/19/13 7/19/13	RM-1.1		HL-20.21 HL-30.11		TC-21.20 TC-22.20	1/16/15 1/17/14		
OIL & GAS PRODUCERS UNDERGROUND PROTECTION SERVICE	OVER 20 FOOT	EXCEPT STRUCTURES OVER 20 FOOT	CB-3.4	1/18/13	MGS-6.1	7/19/13	RM-4.2 RM-4.3		HL-30.21 HL-30.22		TC-41.10 TC-41.20	7/19/13		
1-800-925-0988	TE OF OUR	THE OF OWN	DM-1.1	1/18/13		1/18/13			HL-30.31	1/17/14	TC-41.40	10/18/13		
	JOHN J.	JANE C.	DM-4.4	7/20/12	HW-2.1 HW-2.2		<u>MT-95.30</u> MT-102.10		HL-40.10 HL-50.11		TC-41.50 TC-42.10		SPEC	
<u>PLAN PREPARED BY:</u> JOHN J. DOE & ASSOC., INC.		* (SMITH) *	F-2.1	7/19/13		10 (15 (10		1 /10 /17	HL-60.21		TC-42.20		PROVIS	
CONSULTING ENGINEERS	CISTERS	SCONAL ENTER	F-3.1 F-3.3	7/19/13 7/19/13		10/15/10 10/15/10		7/19/02	HL-60.31	1/16/15	TC-51.11 TC-52.10	1/17/14 10/18/13	WATERWAY 1/23,	
9999 ENGLISH DRIVE	SIGNED: John J. Doe	SIGNED: Jane C. Smith	F-3.4	7/19/13	WQ-1.1	1/18/13					TC-52.20	7/18/14	GEOTECHNIC	
COMPUTERLAND, OHIO 00000	SIGNED:	DATE: 11/11/14			WQ-1.7 WQ-1.2	1/18/13							6/02	

STATE OF OHIO DEPARTMENT OF TRANSPORTATION

WYA-30-9.11

SALEM TOWNSHIP WYANDOT COUNTY

INDEX OF SHEETS:

TITLE SHEET	1	SUPERELEVATION TABLES	270-273
SCHEMATIC PLAN	2-3	INTERSECTION DETAILS	274-276
TYPICAL SECTIONS	4-20	GRADING DETAILS	277-278
GENERAL NOTES	21-23,23A	CHANNEL CROSS SECTIONS	279-280
MAINTENANCE OF TRAFFIC	24-29	TERMINAL DETAILS	281-283
GENERAL SUMMARY	50-52	IMPACT ATTENUATOR DETAILS	284-285
MISCELLANEOUS CALCULATIONS	72,72A-C	SETTLEMENT PLATFORM DETAILS & NOTES	286
PROJECT SITE PLAN	73	UNDERDRAIN DETAILS	287-288
PLAN AND PROFILE - U.S.R. 30	74-83	PREFABRICATED STRUCTURES	289-322
PLAN AND PROFILE - INTERCHANGE RAMPS	84-112	TRAFFIC CONTROL	323-393
PLAN AND PROFILE - MAINTENANCE DRIVE	113-115	LIGHTING	394-409
PLAN AND PROFILE - SERVICE ROAD	116-117	STRUCTURES OVER 20' SPAN:	
PLAN AND PROFILE - CONNECTOR ROAD	118-119	WYA-30-1051	410-422
PLAN AND PROFILE - C.R.108	120-130	WYA-30-1129 WB	423-446
PLAN AND PROFILE - T.R.49	131-134	WYA-30-1129 RAMP B	447-467
PLAN AND PROFILE - T.R.47	135-138	WYA-23-2589 L	468-480
CROSS SECTIONS - U.S.R. 30	139-161	WYA-23-1589 R	481-492
CROSS SECTIONS - INTERCHANGE RAMPS	162-208	WYA-30-1603	493-507
CROSS SECTIONS - MAINTENANCE DRIVE	209-210	RIGHT OF WAY	508-521
CROSS SECTIONS - SERVICE ROAD	211-215	SOIL PROFILE	
CROSS SECTIONS - CONNECTOR ROAD	216-218	SHEETS NOT USED	248,279
CROSS SECTIONS - C.R.108	219-238, 222A		

 \bigcirc

 \bigcirc

 \bigcirc

 \bigcirc

SP -	1302	2-4	
DATE	JUL.	2015	Ι.
			Q

PROJECT DESCRIPTION

CONSTRUCTION OF A 2.24 MILE CONNECTION FROM U.S. 30 TO U.S. 23, WITH A CONNECTING ROAD AT U.S. 30 AND A LIGHTED INTERCHANGE AT U.S. 23. INCLUDING CONSTRUCTION OF STRUCTURES U.S. 30 UNDER T.R. 49, U.S. 30 WB OVER U.S.23 SB, RAMP B, AND U.S. 23 UNDER C.R. 47: REPLACEMENT OF STRUCTURES U.S. 23 NB AND SB OVER LITTLE TYMOCHTEE CREEK; RECONSTRUCTION OF VARIOUS LOCAL ROADS; AND INSTALLATION OF NECESSARY TRAFFIC CONTROL DEVICES.

EARTH DISTURBED AREAS

PROJECT EARTH DISTURBED AREA: 20.6 ACRES ESTIMATED CONTRACTOR EARTH DISTRUBED AREA: 5.4 ACRES NOTICE OF INTENT EARTH DISTURBED AREA: 26.0 ACRES

LIMITED ACCESS

THIS IMPROVEMENT IS ESPECIALLY DESIGNED FOR THROUGH TRAFFIC AND HAS BEEN DECLARED A LIMITED ACCESS HIGHWAY OR FREEWAY BY ACTION OF THE DIRECTOR IN ACCORDANCE WITH THE PROVISIONS OF SECTION 5511.02 OF THE OHIO REVISED CODE.

2013 SPECIFICATIONS

THE STANDARD SPECIFICATIONS OF THE STATE OF OHIO, DEPARTMENT OF TRANSPORTATION, INCLUDING CHANGES AND SUPPLEMENTAL SPECIFICATIONS LISTED IN THE PROPOSAL SHALL GOVERN THIS IMPROVEMENT.

MENTAL ATIONS	
1/21/15 1/17/14	ν Λ F
IAL TONS	Ĺ
PERMIT /15 NL REPORT	Ĺ

HEREBY APPROVE THESE PLANS AND DECLARE THAT THE MAKING OF THIS IMPROVEMENT WILL NOT REQUIRE THE CLOSING TO TRAFFIC OF THE HIGHWAY EXCEPT AS NOTED ON SHEET 25, AND THAT PROVISIONS FOR THE MAINTENANCE AND SAFETY OF TRAFFIC WILL BE AS SET FORTH ON THE PLANS AND ESTIMATES.

APPROVED
DATE

___ DISTRICT DEPUTY DIRECTOR

APPROVED __ DATE ___

___ DIRECTOR, DEPARTMENT OF TRANSPORTATION

W Y A - 30-9 .11	NONE	23436	0 H
) -)

521

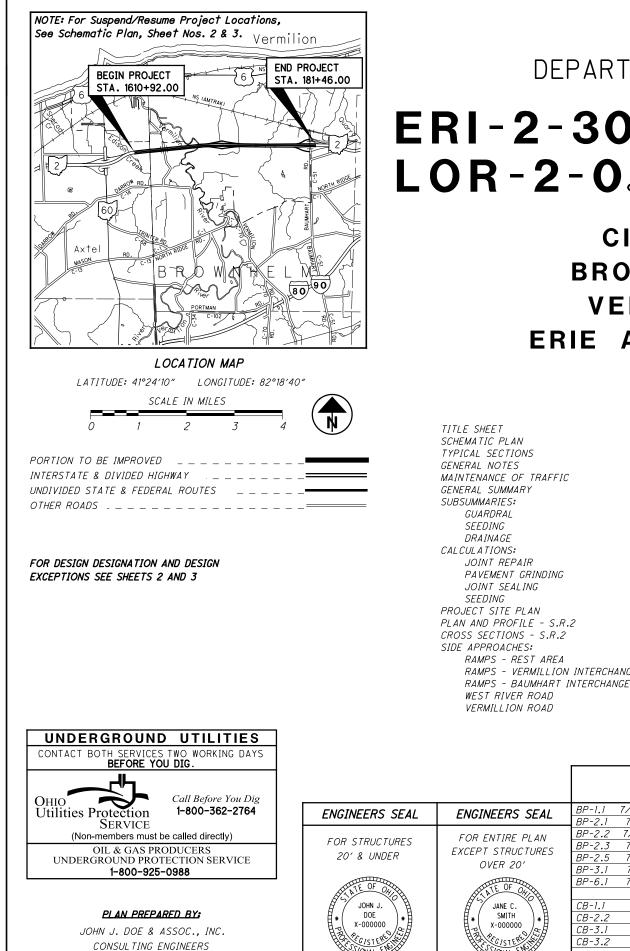
4

ω

C

က

4



COMPUTERLAND, OHIO

STATE OF OHIO DEPARTMENT OF TRANSPORTATION

ERI-2-30.51 AND VARIOUS LOR-2-0.00 AND VARIOUS

CITY OF VERMILION **BROWNHELM TOWNSHIP VERMILION TOWNSHIP** ERIE AND LORAIN COUNTIES

INDEX OF SHEETS:

	1	VERMILLION INTERCHANGE ROAD	139
	2-3	SUNNYSIDE ROAD	140-141
	4-9	CLAUS ROAD	142-143
	10-15	DETAILS:	
	16-59, 59A	PAVEMENT JOINT REPAIR	144-146
	60-62	SHRP PAVEMENT REPAIR	147-154, 154A
		PIER PROTECTION	155-156
	63	APPROACH SLABS	157-158
	64	CURB REMOVAL & SHOULDER REPLACEMENT	159-166
	65-66	CONCRETE SHOULDER	167
		MEDIAN CROSSOVER	168
	74-80	DRAINAGE	169, 169A
	81	SUPERELEVATION TABLES	170-171
	82-83	PREFABRICATED STRUCTURES	172-179
	84-85	WEIGH-IN-MOTION DETAILS	180-185
	89-90	TRAFFIC CONTROL	186-205
	91-108	STRUCTURES OVER 20' SPAN	
	109-122	LOR-2-3001	206-214
		LOR-2-9806	215-223
	123-128	LOR-2-1070	224-233
IGE	129-132	LOR-2-1511	234-242
Έ	133-134	LOR-2-2231	243-251
	135-136	LOR-2-2621	252-261
	137-138	LOR-2-3331	262-267
		SOIL PROFILES	
		TRAFFIC CONTROL	186-205
		SHEETS NOT USED	67-73,86-88

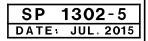
Call Before You Dig				STANDARD	CONSTRUCTIO	V DRAWINGS		SUPPLEMENTA SPECIFICATION
Protection 1-800-362-2764	ENGINEERS SEAL	ENGINEERS SEAL	BP-1.1 7/28/00 BP-2.1 7/19/13			TC-18.24 1/17, TC-22.20 1/17,		800-2015 1/21/ 832 1/17/
SERVICE n-members must be called directly)	FOR STRUCTURES	FOR ENTIRE PLAN	BP-2.2 7/18/08	MGS-3.1 7/18/14	HL-30.11 1/16/15	TC-41.10 7/19	/13	
OIL & GAS PRODUCERS RGROUND PROTECTION SERVICE	20' & UNDER	EXCEPT STRUCTURES OVER 20'	BP-2.3 7/18/14 BP-2.5 7/19/13	MGS-4.2 7/19/13	HL-30.31 1/17/14	TC-41.20 10/18. TC-41.40 10/18.	/13	
1-800-925-0988		DVEN 20	BP-3.1 7/18/14 BP-6.1 7/19/13			TC-41.50 10/18. TC-42.10 10/18.		
	JOHN J.	JANE C.	CB-1.1 1/18/13	RM-4.2 6/4/14	MT-95.30 7/18/14	TC-42.20 10/18. TC-51.11 1/17.		
PLAN PREPARED BY:			CB-2.2 1/17/14	RM-4.3 7/18/14	MT-95.31 7/18/14	TC-52.10 10/18	/13	
OHN J. DOE & ASSOC., INC. CONSULTING ENGINEERS	ECISTER CONTRACTOR	THE PECISTER	CB-3.1 1/18/13 CB-3.2 1/18/13		MT-96.20 7/19/13		/14	- SPECIAL PROVISIONS
9999 ENGLISH DRIVE				EXJ-4-87 7/19/02		TC-65.11 7/18, TC-72.20 7/18,		WATERWAY PERM
OMPUTERLAND, OHIO 00000	SIGNED: John J. Doe DATE: 11-11-14	SIGNED: <u>Jane C. Smith</u> DATE: <u>11-11-14</u>	DM-4.4 7/20/12	RB-1-55 7/19/13		TC-82.10 10/18,	/13	- 1/23/14

 \bigcirc

 \bigcirc

 \bigcirc

 \bigcirc



ω -

2

S

Ξ

ш

. M

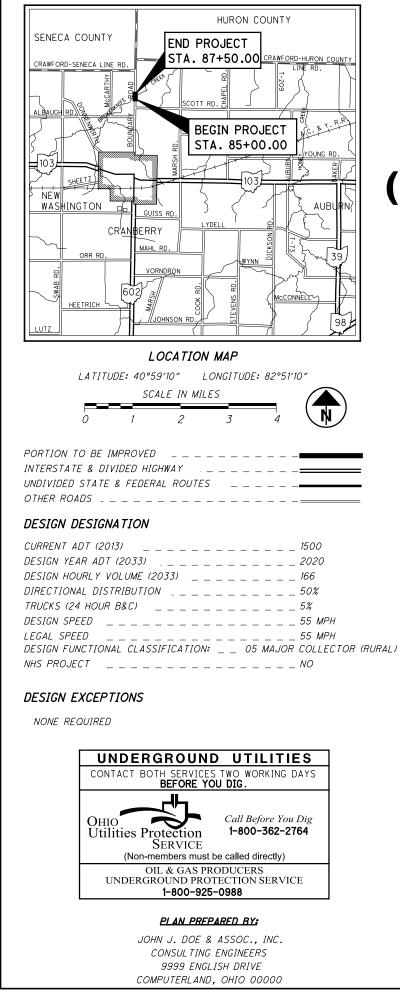
PROJECT DESCRIPTION

REHABILITATION OF 1.72 MILES OF EXISTING PAVEMENT AND SHOULDERS FOR ONGOING RESEARCH PROJECTS INCLUDING THE INSTALLATION OF WEIGH-IN-MOTION INSTRUMENTATION AND THE REHABILITATION OF BRIDGES UNDER WEST REIVER ROAD. VERMILION ROAD. VERMILION INTERCHANGE ROAD, SUNNYSIDE ROAD AND CLAUS ROAD AND OVER THE VERMILION RIVER AND BAUMHART ROAD.

EARTH DISTURBED AREAS

PROJECT EARTH DISTURBED AREA: 9.5 ACRES ESTIMATED CONTRACTOR FARTH DISTURBED AREA: 2.6 ACRES

NOTICE OF INTEN	T EARTH DISTURBED AREA:	12.1 ACRES	PID
LIMITED ACC	ESS		
TRAFFIC AND HAS HIGHWAY OR FREE	T IS ESPECIALLY DESIGNED FOR T S BEEN DECLARED A LIMITED A WAY BY ACTION OF THE DIREC H THE PROVISIONS OF SECTION VISED CODE.	ACCESS TOR IN	CONSTRUCTION PROJECT NO.
2013 SPECIFI	CATIONS		CTION
OHIO, DEPARTMEN CHANGES AND SUP	PECIFICATIONS OF THE STATE ON NT OF TRANSPORTATION, INCLU PPLEMENTAL SPECIFICATIONS L SHALL GOVERN THIS IMPROVE	JDING ISTED	CONSTRUC
			RAILROAD INVOLVEMEN
THE MAKING OF THE CLOSING TO THE RAMPS AND 16 & 17 AND AS PROVISIONS FO	ROVE THESE PLANS AND DECLAI THIS IMPROVEMENT WILL NOT D TRAFFIC OF THE HIGHWAY EXC SIDE ROADS AS DESCRIBED ON SHOWN ON SHEETS 19-22, AND OR THE MAINTENANCE AND SAFE BE AS SET FORTH ON THE PLAN	REOUIRE EPT FOR I SHEETS D THAT ETY OF	1 AND VARIOUS
			0°5
APPROVED DATE APPROVED	DISTRICT DEPUTY DIRECTOR	?	ERI-2-30,5



STATE OF OHIO DEPARTMENT OF TRANSPORTATION

CRA-C.R. 6-1.61 (BOUNDARY RD.) PART 1 CRANBERRY TOWNSHIP

CRAWFORD COUNTY

FOR PART 2, SEE CAR-C.R. 31 (SCOTT RD.)

INDEX OF SHEETS:

TITLE SHEET	1
SCHEMATIC PLAN	2
TYPICAL SECTIONS	3-4
GENERAL NOTES	5
MAINTENANCE OF TRAFFIC	6
DETOUR PLAN	7
MAINTENANCE OF TRAFFIC	8-9
GENERAL SUMMARY AND CALCULATIONS	10
PROJECT SITE PLAN	11
PLAN AND PROFILE	12-13
CROSS SECTIONS	14-17
PREFABRICATED STRUCTURES	18-21
RIGHT OF WAY	22-27
SOIL PROFILES	

ENGINEERS SEAL:]							
FOR DESIGN CHANGES								
NOTED ON SHEET 4								
ATTALE OF OHION								
JOHN J. DOE X-000000					PARTS I	AND 2		
RELECOSTENS			Si	TANDARD	CONSTRUCTIO	N DRAWINGS	SUPPLEN SPECIFIC	
SIGNED: John J. Doe	BP-3.1	7/18/14	RM-1.1	7/18/14			800-2015	1/21/15
DATE:11/11/14	0, 0.,	1710711					832	1/17/14
DATE:	CB-1.1		AS-1-81	1/18/13				
ENGINEERS SEAL:	CB-1.2	1/18/13	TST-1-99	1/17/14			L	
FOR ENTIRE PLAN EXCEPT							 	
STRUCTURES 20' & OVER	DM-1.1			0 7/19/13			_	
The Office	DM-4.4	1/20/12	MT-110.10	7/19/13			+	
ALTANE OF OHIEL	MGS-1.1	7 /10 /17	TC-41.20	10 /10 /17			<u> </u>	
	MGS-7.1 MGS-2.1		TC-41.20					
目*(x-000000)*月	MGS-4.2		TC-52.10				- SPEC	CIAL
A CONSTERNING	MGS-5.3		TC-52.20				PROVI	SIONS
HSS ONAL ENDER	1000 0.0	17 107 10					WATERWA)	Y PERMIT
	HW-2.1	1/18/13					1/23	
SIGNED: Jone C. Smith	HW-2.2	1/18/13					1	
DATE:11/11/14								

 \bigcirc

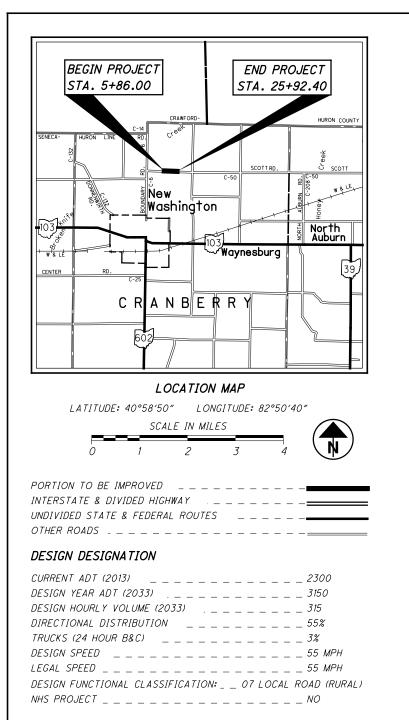
 \bigcirc

 \bigcirc

 \bigcirc

	SP 1302-6(a) DATE: JUL. 2015	CT NO.	212)
PROJECT DESCH	RIPTION	OJE(2
ROAD) BY REPLACE TRUSS STRUCTURE A PRECAST PREST	0.04 MILE OF C.R. 6 (BOUNDARY EMENT OF AN EXISTING STEEL OVER BROKEN KNIFE CREEK WITH RESSED BOX BEAM TYPE STRUCTURE ACH RECONSTRUCTION.	FEDERAL PROJECT NO	E017
EARTH DISTUR	RBED AREAS		
	ISTURBED AREA: 1.7 ACRES ACTOR EARTH DISTRUBED AREA: 0.6 ACRES TEARTH DISTURBED AREA: 4.9 ACRES	. ON (988
2013 SPECIFIC	CATIONS	PID	24
OHIO, DEPARTMEN	PECIFICATIONS OF THE STATE OF T OF TRANSPORTATION, INCLUDING PLEMENTAL SPECIFICATIONS LISTED		
IN THE PROPOSAL	SHALL GOVERN THIS IMPROVEMENT.	CONSTRUCTION PROJECT NO	
THE MAKING OF TH CLOSING TO TRAFI	VE THESE PLANS AND DECLARE THAT HIS IMPROVEMENT WILL REQUIRE THE FIC OF THE HIGHWAY AND THAT DE- ROVIDED AS INDICATED ON SHEET 7.	RAILROAD INVOLVEMENT	NONE
APPROVED	CRAWFORD COUNTY COMMISSIONER		
DATE	CNAWFOND LOONTF COMMISSIONEN		-
APPROVED			F
DATE	CRAWFORD COUNTY COMMISSIONER		A B
		-	<u> </u>
APPROVED		6	ۍ ⁽
DATE	CRAWFORD COUNTY COMMISSIONER		
		1 -	<u>ה</u>
APPROVED			•
	ENGINEER, CRAWFORD COUNTY		•
DA TE	ENGINEER, CRAWFORD COUNTY		•
DATE	ENGINEER, CRAWFORD COUNTY		•
DATE	ENGINEER, CRAWFORD COUNTY		•
DATE APPROVED DATE APPROVED	ENGINEER, CRAWFORD COUNTY		•

. _ _ _ _ _ _ _ _ _



DESIGN EXCEPTIONS

NONE REQUIRED



STATE OF OHIO DEPARTMENT OF TRANSPORTATION **CRA-C.R.31** (SCOTT RD.) PART 2

CRANBERRY TOWNSHIP CRAWFORD COUNTY

FOR PART 1, SEE CRA-C.R. 6-1.61 (BOUNDARY RD.)

INDEX OF SHEETS:

1
2
3
4
5
6-8
9
10
11
12-17
18-25
26
27-35

		SUPPLEMENTAL SPECIFICATIONS	
ENGINEERS SEAL:			SEE PART 1
TE OF OH		SEE PART 1	
JOHN J. * DOE X-000000			
X-000000			SPECIAL PROVISIONS
WOONAL CITIS			
SIGNED: John J. Doe	_		SEE PART 1
DATE:	-1		

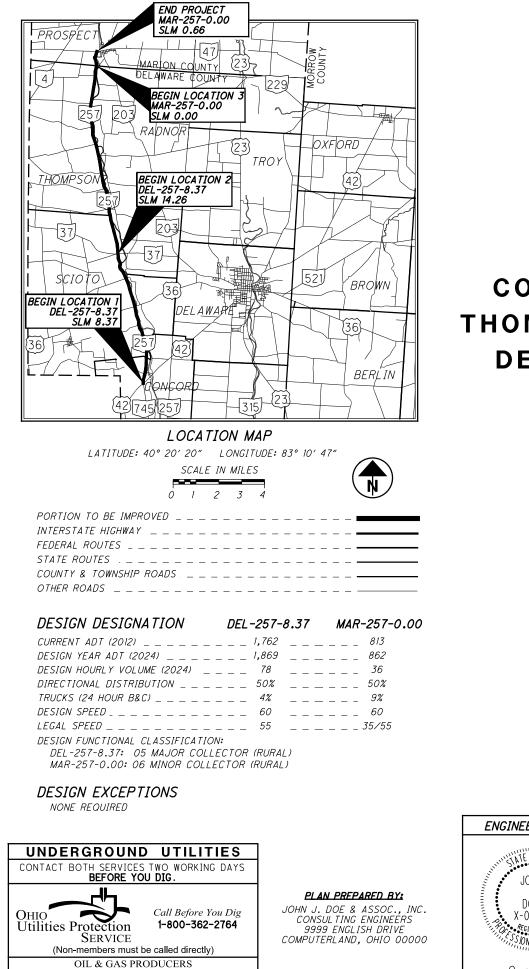
 \bigcirc

 \bigcirc

 \bigcirc

 \bigcirc

			02-6(b) JUL: 2015		
PROJECT DES IMPROVEMENT BY RECONSTRUC MENT TO ELIMII INCLUDING UPGF SIGNING AND PA	OF 0.38 MILE CTION OF EXIS VATE HAZARDO RADING OF GU VEMENT MARK	OF C.R. 31 (SC STING VERTICAL DUS VERTICAL C ARDRAIL, DRAIN INGS.	OTT RD) ALIGN- URVES	FEDERAL PROJECT NO.	E025 (319)
NOTICE OF INTE	TRACTOR EAR ENT EARTH DIS F ICATIONS SPECIFICATIO ENT OF TRAN. UPPLEMENTAL	TH DISTRUBED STURBED AREA: DNS OF THE ST, SPORTATION, II SPECIFICATION	NCLUDING IS LISTED	5	24988
				ENT CONSTRUCTION PROJECT NO.	
I HEREBY APPR THE MAKING OF CLOSING TO TR TOURS WILL BE	THIS IMPROV AFFIC OF THE	HIGHWAY AND	QUIRE THE THAT DE-	RAILROAD INVOLVEMEN	NONE
APPROVED DATE	CRAWFOI	RD COUNTY CON	MISSIONER	31	ART 2
APPROVED DATE APPROVED DATE APPROVED APPROVED	CRAWFOF			CRA-C.R	ť Ľ
APPROVED	DISTRICT	DEPUTY DIREC	TOR		(SCO1
DATE		R, DEPARTMENT RTATION	OF	E	$\frac{1}{35}$



SI

		STANDARD CONSTRUCTION DRAWINGS			SUPPLEMENTAL SPECIFICATIONS		
	BP-3.1	7/18/14			800-2015	1/21/15	
ENGINEERS SEAL					821	04/20/12	
	MT-97.11	7/18/14			<i>832</i>	1/17/14	
	MT-97.12	7/18/14					
IN STATE OF OHIO	MT-99.20	7/19/13					
JOHN ••	MT-105.10	7/19/13					
DOE	TC-41.20	10/18/13					
X-000000	TC-42.20	10/18/13					
POR REGISTERED	TC-52.10	10/18/13			SPE	CIAL	
SIONALENON	TC-52.20	7/18/14				ISIONS	
	TC-65.10	1/17/14					
IGNED: John J. Doe	TC-65.11	7/18/14					
	- TC-71.10	1/17/14					
ATE: 01/21/11	TC-82 10	10/18/13					

STATE OF OHIO DEPARTMENT OF TRANSPORTATION

DEL-257-8.37 MAR-257-0.00

VILLAGE OF PROSPECT CONCORD AND SCIOTO TOWNSHIPS THOMPSON AND PROSPECT TOWNSHIPS DELAWARE AND MARION COUNTIES

INDEX OF SHEETS:

TITLE	1
TYPICAL DETAILS	2 - 3
GENERAL NOTES	4 - 5
MAINTENANCE OF TRAFFIC NOTES	6 - 7
GENERAL SUMMARY	8
PLAN SUBSUMMARY	9
PAVEMENT MARKING SUBSUMMARY	10
RPM SUBSUMMARY	11

0

 \bigcirc

 \bigcirc

UNDERGROUND PROTECTION SERVICE

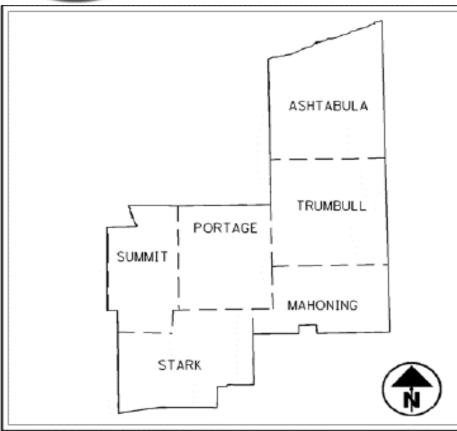
1-800-925-0988

 \bigcirc

SP 1302-7 DATE: JUL: 2015]
PROJECT DESCRIPTION	
SPOT PAVEMENT REPAIRS ON SR-257 IN DELAWARE COUNTY BETWEEN SLM 8.37 (US-42/SR-745) AND SLM 14.26 (SR-37).	ECT NO.
6' WIDE CONTINUOUS SLOT PAVING ON OUTSIDE EDGE OF SR-257 BEGINNING AT SLM 14.26 (SR-37) IN DELAWARE COUNTY AND ENDING AT SR-47 IN MARION COUNTY (SLM 0.66).	FEDERAL PROJECT
EARTH DISTURBED AREA:	
PROJECT EARTH DISTURBED AREA N/A* EST. CONTRACTOR EARTH DISTURBED AREA N/A* NOTICE OF INTENT EARTH DISTURBED AREA N/A*	
* MAINTENANCE PROJECT	
2013 SPECIFICATIONS	PID NO. 93708
ZUIS SPECIFICATIONS THE STANDARD SPECIFICATIONS OF THE STATE OF	
OHIO, DEPARTMENT OF TRANSPORTATION, INCLUDING CHANGES AND SUPPLEMENTAL SPECIFICATIONS LISTED IN THE PROPOSAL SHALL GOVERN THIS IMPROVEMENT.	CONSTRUCTION PROJECT NO.
I HEREBY APPROVE THESE PLANS AND DECLARE THAT THE MAKING OF THIS IMPROVEMENT WILL NOT REQUIRE THE CLOSING TO TRAFFIC OF THE HIGHWAY AND THAT PROVISIONS FOR THE MAINTENANCE AND SAFETY OF TRAFFIC WILL BE AS SET FORTH ON THE PLANS AND ESTIMATES. APPROVED)EL - 257 - 8 .37 1AR - 257 - 0.00
	u ≥
APPROVED	
DATE DIRECTOR, DEPARTMENT OF TRANSPORTATION	
	$\left \begin{array}{c} 1 \\ 11 \end{array} \right $



STATE OF OHIO, DEPARTMENT OF TRANSPORTATION



LATITUDE: 40° 17' 52" LONGITUDE: 83° 02' 58"

Project Earth Disturbed Area: N/A (Maintenance Project)

Est. Contractor Earth Disturbed Area: N/A (Maintenance Project)

Notice of Intent Earth Disturbed Area: N/A (Maintenance Project)

Railroad Involvement: None

DESIGN DESIGNATION: See Sheet _____

DESIGN EXCEPTIONS: None

UNDERGROUND UTILITIES



D04-PMF-FY14

FAST DRY PAVEMENT MARKINGS

CONSTRUCTION PROJECT NUMBER: 14-1234 PID NO: 12345 FEDERAL PROJECT NUMBER: <u>100% STATE</u>

PROJECT DESCRIPTION:

PLACEMENT OF PAVEMENT MARKING USING FAST DRY AT EXISTING LOCATIONS.

2013 SPECIFICATIONS

THE STANDARD SPECIFICATIONS OF THE STATE OF OHIO, DEPARTMENT OF TRANSPORTATION. INCLUDING CHANGES AND SUPPLEMENTAL SPECIFICATION LISTED IN THE PROPOSAL SHALL GOVERN THIS IMPROVEMENT.

LIMITED ACCESS:

THIS IMPROVEMENT IS ESPECIALLY DESIGNED FOR THROUGH TRAFFIC AND HAS BEEN DECLARED A LIMITED ACCESS HIGHWAY OR FREEWAY BY THE ACTION OF THE DIRECTOR IN ACCORDANCE WITH THE PROVISIONS OF SECTION 5511.02 OF THE OHIO REVISED CODE.

I HEREBY APPROVE THESE PLANS AND DECLARE THAT THE MAKING OF THIS IMPROVEMENT WILL NOT REQUIRE THE CLOSING TO TRAFFIC OF THE HIGHWAY AND THAT PROVISIONS FOR THE MAINTENANCE AND SAFETY OF TRAFFIC WILL BE AS SET FORTH ON THE

I	
	SERVICE
	(Non-members must be called directly)
ĺ	OIL & GAS PRODUCERS
	UNDERGROUND PROTECTION SERVICE

1-800-925-0988

Allen Bíehl, P.E.

DISTRICT DEPUTY DIRECTOR

DATE: April

PLANS AND ESTIMATES.

Apríl 1, 2014

PLANS	PREPARED BY:

JOHN J. DOE & ASSOCIATES CONSULTING ENGINEERS 999 ENGLISH DRIVE COMPUTERLAND, OHIO 00000

APPROVED:

DIRECTOR, DEPARTMENT OF TRANSPORTATION

Jerry Wray

DATE:

May 1, 2014

ENGINEERS SEAL:	STANDARD CONSTRUCTION DRAWINGS					SUPPLEMENTAL			
ATE OF OUT		STANDARD CONSTRUCTION DRAWINGS				SPECIFICATIONS			
I'I'I' STATE AND THE	MT-95.30	07/18/14	MT-105.10	07/19/13	TC-41.20	10/18/13		800-2015	1/15/2015
	MT-95.31	07/18/14			TC-72.20	07/18/14		832	1/17/2014
	MT-95.32	07/18/14							
	MT-95.50	07/19/13							
	MT-98.10	07/18/14						SF	PECIAL
SSOULLE FUG	MT-98.11	07/18/14						PROVISIONS	
A A A A A A A A A A A A A A A A A A A	MT-98.20	07/18/14							NONE
SIGNED: John Doc	MT-98.22	07/18/14							
	MT-98.28	07/18/14							
DATE:11-11-14	MT-99.20	07/19/13							